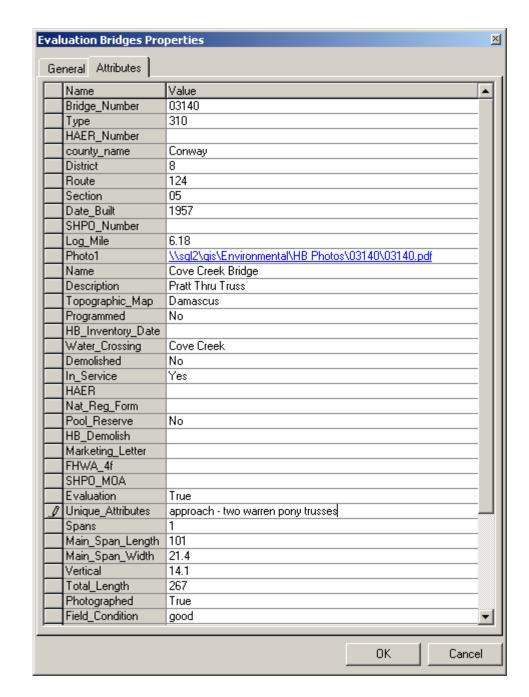


## **Pratt Thru Truss**

(20)

- In-Service NR Pratt Thru Truss (4)
- O Demolished NR and RP Pratt Thru Truss (0)
- Preserved Pratt Thru Truss (1)
- Reserve Pool Pratt Thru Truss (1)
- Evaluation Pratt Thru Truss (14)





EVALUATION BRIDGE #03140
STATE HIGHWAY 124
CONWAY COUNTY
PRATT THRU TRUSS
CONDITION – GOOD

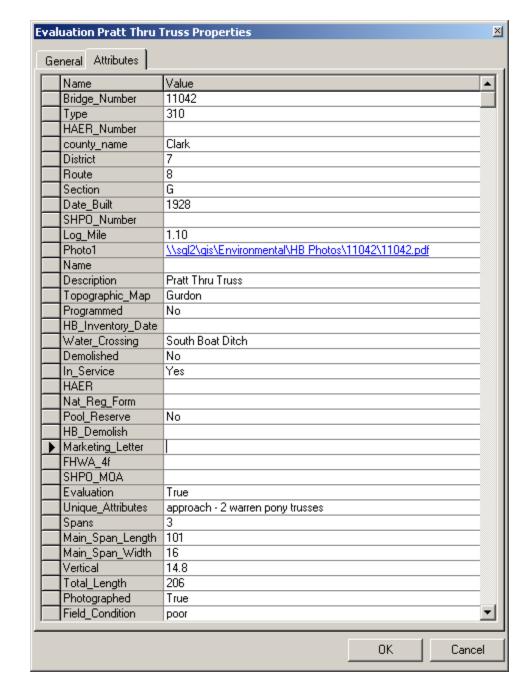
BUILDER – FORSGREN BROTHERS, FORT SMITH, AR



	General	Attributes
	Name	Value
٠	Bridge_Number	10631
	Туре	310
	HAER_Number	
	county_name	Benton
	District	9
	Route	196
	Section	L
	Date_Built	1922
	SHPO_Number	
	Log_Mile	0.29
	Photo1	\\sql2\qis\Environmental\HB Photos\10631\10631.pdf
	Name	
	Description	Pratt Thru Truss
	Topographic_Map	Gallatin
	Programmed	No
	HB_Inventory_Date	
	Water_Crossing	Illinois River
	Demolished	No
	In_Service	Yes
	HAER	
	Nat_Reg_Form	
	Pool_Reserve	No
	HB_Demolish	
	Marketing_Letter	
	FHWA_4f	
	SHPO_MOA	
	Evaluation	True
	Unique_Attributes	pin-connected
	Spans	1
	Main_Span_Length	126
	Main_Span_Width	16
	Vertical	13.5
	Total_Length	206
ĺ	Photographed	True
	Field_Condition	good

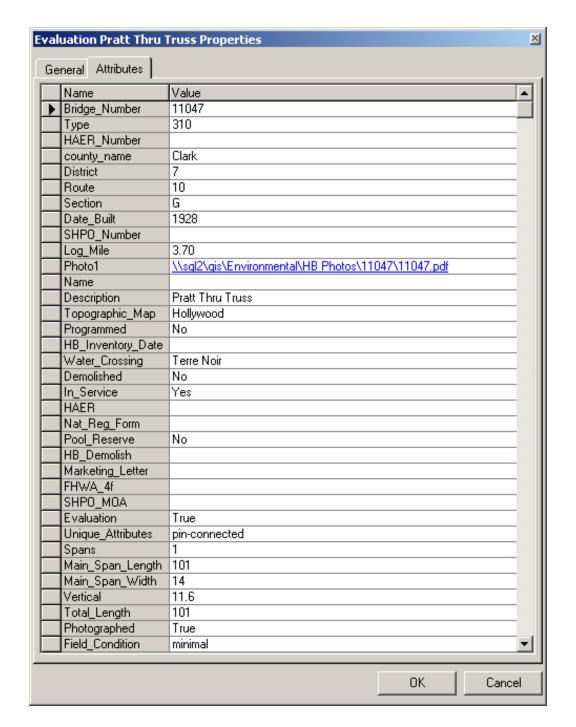
EVALUATION BRIDGE #10631
COUNTY ROAD 196
BENTON COUNTY
PRATT THRU TRUSS
CONDITION - GOOD
BUILDER - UNKNOWN





EVALUATION BRIDGE #11042
COUNTY ROAD 8
CLARK COUNTY
PRATT THRU TRUSS
CONDITION - POOR
BUILDER - UNKNOWN





EVALUATION BRIDGE #11047

COUNTY ROAD 10

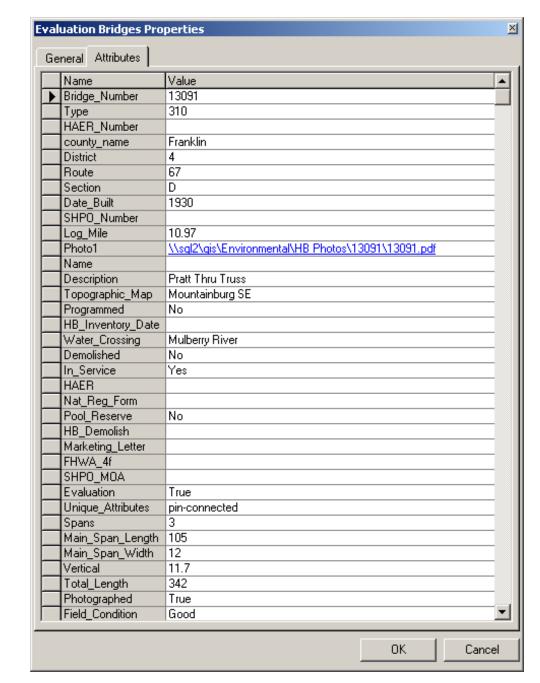
CLARK COUNTY

PRATT THRU TRUSS

CONDITION – MINIMAL

BUILDER - UNKNOWN





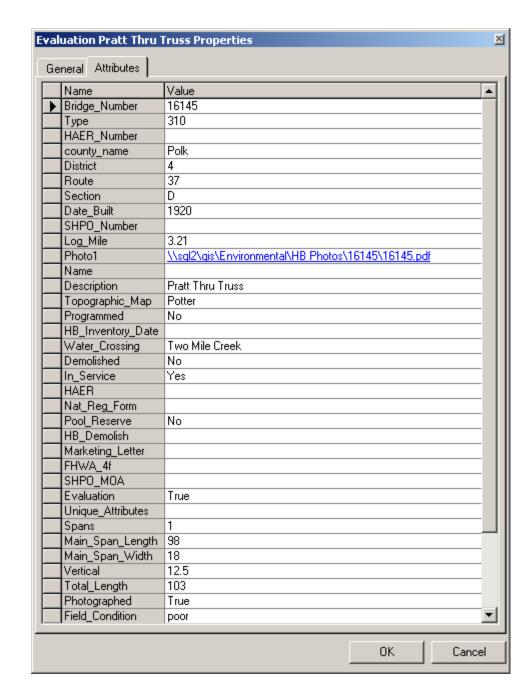
EVALUATION BRIDGE #13091
COUNTY ROAD 67
FRANKLIN COUNTY
PRATT THRU TRUSS
CONDITION - GOOD
BUILDER - UNKNOWN



Name	Value
Bridge_Number	14014
Type	310
HAER_Number	310
county_name	Independence
District	5
Route	County Road 58
Section	K
Date_Built	1909
SHPO_Number	
Log_Mile	2.670
Photo1	\\sql2\qis\Environmental\HB Photos\14014\14014.pdf
Name	
Description	Pratt Thru Truss
Topographic_Map	Newark
Programmed	No
HB_Inventory_Date	
Water_Crossing	Unnamed Creek
Demolished	No
In_Service	Yes
HAER	
Nat Reg Form	
Pool Reserve	Yes
HB_Demolish	
Marketing Letter	
FHWA_4f	
SHPO MOA	
Evaluation	False
Unique_Attributes	pin-connected
Spans	1
Main_Span_Length	110
Main_Span_Width	12
Vertical	11.6
Total_Length	192
Photographed	True
Field_Condition	poor

## EVALUATION BRIDGE #14014 RESERVE POOL COUNTY ROAD 58 INDEPENDENCE COUNTY PRATT THRU TRUSS CONDITION – MINIMAL BUILDER - UNKNOWN





EVALUATION BRIDGE #16145

COUNTY ROAD 37

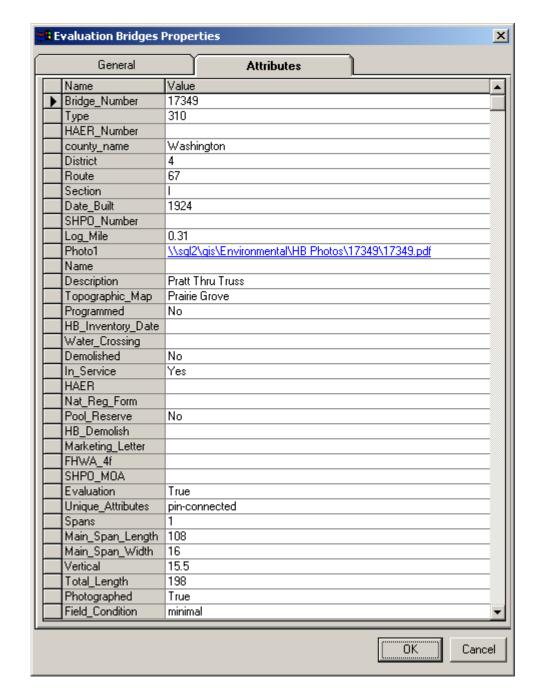
POLK COUNTY

PRATT THRU TRUSS

CONDITION - POOR

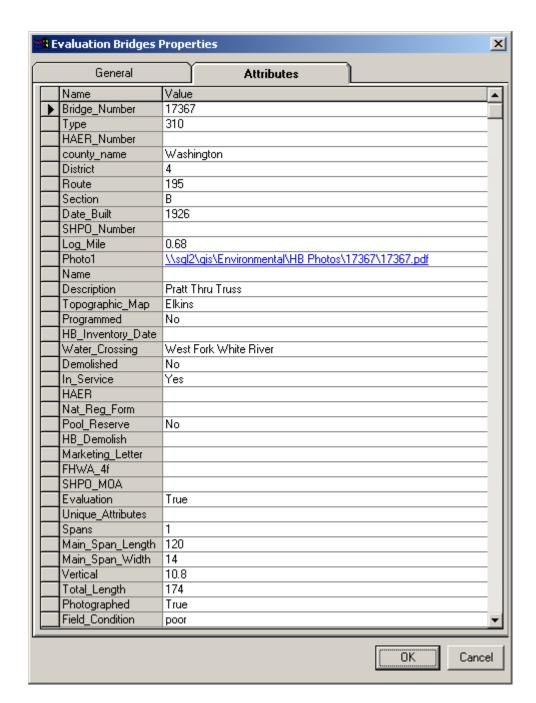
BUILDER - UNKNOWN





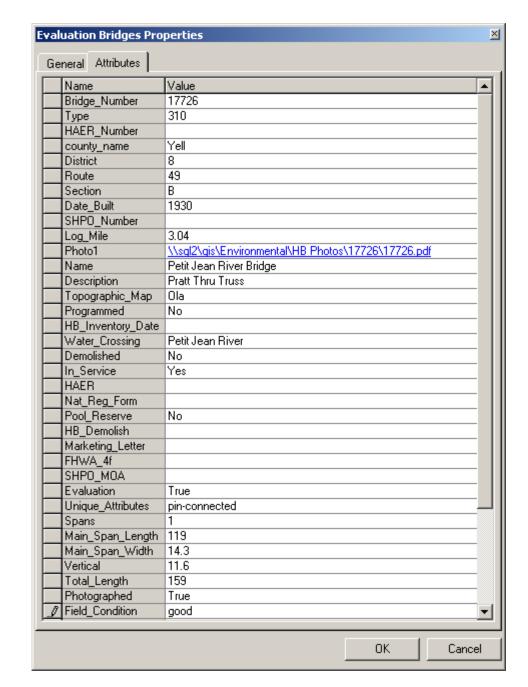
EVALUATION BRIDGE #17349
COUNTY ROAD 67
WASHINGTON COUNTY
PRATT THRU TRUSS
CONDITION – MINIMAL
BUILDER - UNKNOWN





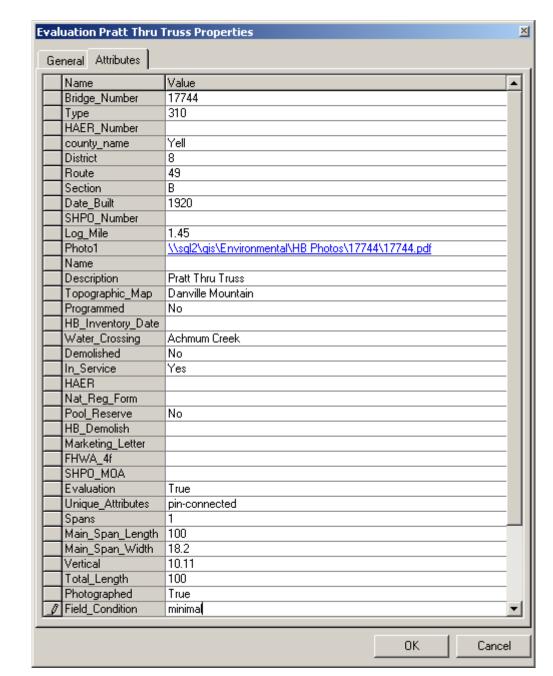
EVALUATION BRIDGE #17367
COUNTY ROAD 195
WASHINGTON COUNTY
PRATT THRU TRUSS
CONDITION - POOR
BUILDER - UNKNOWN





EVALUATION BRIDGE #17726
COUNTY ROAD 49
YELL COUNTY
PRATT THRU TRUSS
CONDITION - GOOD
BUILDER - VINCENNES BRIDGE COMPANY





EVALUATION BRIDGE #17744

COUNTY ROAD 49

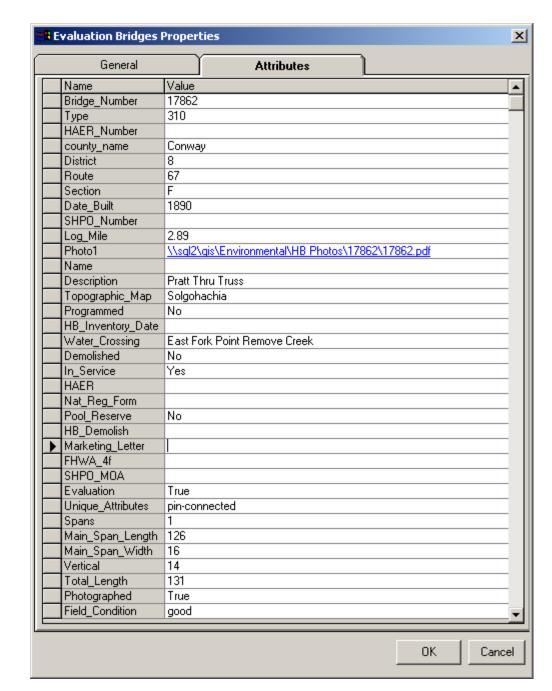
YELL COUNTY

PRATT THRU TRUSS

CONDITION – MINIMAL

BUILDER – VINCENNES BRIDGE COMPANY





EVALUATION BRIDGE #17862

COUNTY ROAD 67

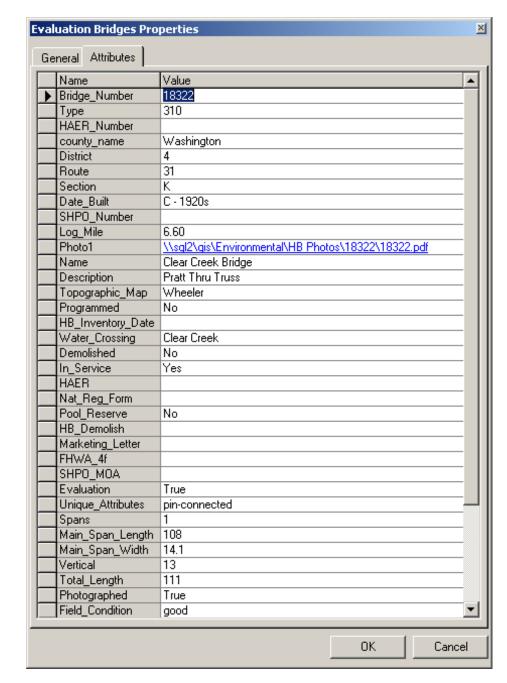
CONWAY COUNTY

PRATT THRU TRUSS

CONDITION – GOOD

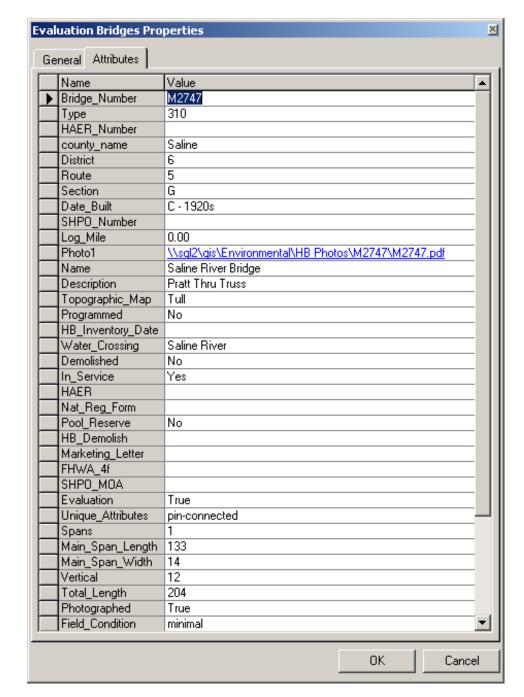
BUILDER – WROUGHT IRON BRIDGE COMPANY





EVALUATION BRIDGE #18322
COUNTY ROAD 31
WASHINGTON COUNTY
PRATT THRU TRUSS
CONDITION - GOOD
BUILDER - UNKNOWN





EVALUATION BRIDGE #M2747

COUNTY ROAD 5

SALINE COUNTY

PRATT THRU TRUSS

CONDITION – MINIMAL
BUILDER - UNKNOWN